





Being able to access information that will enable you to make informed decisions is vital.

The beauty of TRACKER Reports is that such information is available to you 24 hours a day simply by accessing our website or via mobile phone. Using a combination of satellite GPS (Global Positioning System) and GSM mobile phone technology, TRACKER Reporter automatically reports real time information at defined time intervals.

This information will make a huge difference to everyday decision making and the rewards will become apparent immediately.

The knowledge that you will be provided with will enable you to make better choices and save money both in the short term by identifying inefficiencies, and in the long term by giving you the insight to improve the way your business works.

The format of the reports you'll receive is designed to be clear and easy to read so you'll know exactly what you're looking at and as these reports can be sent daily, or weekly, they'll save you time in other ways too — doing the payroll and job costing will be so much easier. To make the reports really user friendly, we can add customer names and locations to the database for you,

or you can do this yourself if you'd rather. This will make it easy for you to recognise at a glance journeys that are made on a regular basis.

When using the internet, an individual secure internet site will give you full access to your fleet information, meaning you can get up to date reports from any PC equipped with an internet browser, wherever you are.

No areas are left to chance; reports include Time Sheets, Address Travel, Travel, Travel Cost and Fleet Utilisation. These help you, amongst other things, to confirm compliance with Working Time Directives, calculate the cost of completing a job, optimise your fleets activity and size and be confident of call verification.

To benefit from this information, simply fit a TRACKER Reporter unit in each of your vehicles. It's easy to install, easy to use and makes the process of fleet management easier to monitor and manage. All in all, it's the sort of information that you really can't afford to be without.



INDIVIDUAL REPORTS

Travel Report	1
Travel Cost Report	2
Address Travel Report	3
Time Sheet Report	4
Stopped Report	5
Monthly Mileage Report	6
Activity Report	7
Email Alert Notification	8
VAM Alert Report	9
Duty of Care Report	10

GROUP REPORTS

Time Summary Report	11
Fleet Utilisation Report	12
Weekly Exceptions Report	13
Fleet Visit Report	14
Congestion Report	15
Fleet Duty of Care Report	16
Fleet Weekly Time Sheet Summary	17
Fleet Distance Summary	18
Email Report	19
Route Replay	20
Fleet Summary Report	21-22
Standard Screen Layout	23



The Travel Reports combine data collected automatically on start, stop, location and mileage into a report detailing journeys taken over a specified period. For special applications, where deliveries may be made without stopping the engine, the user can elect to count an idling condition as a stop.

TRACKER Vehicle Asset Management System



Travel Report

Fleet Information ACME Trucking Vehicle John Smith - ABC 123

Groups 7 seaters **ESN** G43712

Time Period Sat 19/01/08 00:00:00 - Mon 21/01/08 00:00:00

Shift Pattern 00:00:00 - 23:59:00

Start Stop		Location At Stop	Distance Travelled	Travel	Stopped
19/01/2008 09:15:26	19/01/2008 09:15:55	Private Journey	0.00 mi	0:00:29	0:02:47
19/01/2008 09:18:42	19/01/2008 09:28:35	On B4122, 0.84 mi S of Lower Stanton St Quintin, Wiltshire	6.25 mi	0:09:53	0:03:22
19/01/2008 09:31:57	19/01/2008 09:40:24	Private Journey	5.00 mi	0:08:27	0:47:06
19/01/2008 10:27:30	19/01/2008 10:57:19	On Hornbury Close, 0.13 mi W of Minety, Wiltshire	16.88 mi	0:29:49	1:21:56
19/01/2008 12:19:15	19/01/2008 12:47:29	At ACME TRUCKING, 1.36 mi NE of Easton, Wiltshire	16.25 mi	0:28:14	0:42:17
19/01/2008 13:29:46	19/01/2008 13:32:52	Private Journey	0.00 mi	0:03:06	0:09:28
19/01/2008 13:58:57	19/01/2008 14:05:08	Private Journey	0.63 mi	0:06:11	0:12:10
19/01/2008 14:17:18	19/01/2008 14:21:43	Private Journey	0.63 mi	0:04:25	0:30:15
19/01/2008 14:51:58	19/01/2008 14:58:03	At ACME TRUCKING, 1.36 mi NE of Easton, Wiltshire	1.88 mi	0:06:05	21:28:35
		Daily Business Mileage	41.25 mi		
		Daily Private Mileage	6.25 mi		
20/01/2008 12:26:38	20/01/2008 12:38:48	On Westlands Lane, 0.32 mi N of Whitley, Wiltshire	0.63 mi	0:12:10	0:03:08
20/01/2008 12:41:56	20/01/2008 12:43:17	0.38 mi N of Whitley, Wiltshire	0.00 mi	0:01:21	0:05:26
20/01/2008 12:48:43	20/01/2008 12:50:11	0.34 mi N of Whitley, Wiltshire	0.00 mi	0:01:28	0:01:44
					0.20.15
	20/01/2008 13:20:54	Private Journey	4.38 mi	0:28:59	0:20:15
<i>12:51:55</i> 20/01/2008		Private Journey At ACME TRUCKING, 1.36 mi NE of Easton, Wiltshire	4.38 mi 10.63 mi	0:28:59	2:58:10
12:51:55 20/01/2008 13:41:09 20/01/2008	13:20:54 20/01/2008	At ACME TRUCKING, 1.36 mi NE			
12:51:55 20/01/2008 13:41:09 20/01/2008 17:01:04 20/01/2008	13:20:54 20/01/2008 14:02:54 20/01/2008	At ACME TRUCKING, 1.36 mi NE of Easton, Wiltshire At ACME TRUCKING, 1.37 mi NE	10.63 mi	0:21:45	2:58:10
12:51:55 20/01/2008 13:41:09 20/01/2008 17:01:04 20/01/2008	13:20:54 20/01/2008 14:02:54 20/01/2008 17:10:52 20/01/2008	At ACME TRUCKING, 1.36 mi NE of Easton, Wiltshire At ACME TRUCKING, 1.37 mi NE of Easton, Wiltshire At ACME TRUCKING, 1.36 mi NE	10.63 mi	0:21:45 0:09:48	2:58:10 5:14:50
12:51:55 20/01/2008 13:41:09 20/01/2008 17:01:04 20/01/2008	13:20:54 20/01/2008 14:02:54 20/01/2008 17:10:52 20/01/2008	At ACME TRUCKING, 1.36 mi NE of Easton, Wiltshire At ACME TRUCKING, 1.37 mi NE of Easton, Wiltshire At ACME TRUCKING, 1.36 mi NE of Easton, Wiltshire	10.63 mi 0.00 mi 3.13 mi	0:21:45 0:09:48	2:58:10 5:14:50
20/01/2008 12:51:55 20/01/2008 13:41:09 20/01/2008 17:01:04 20/01/2008 22:25:42	13:20:54 20/01/2008 14:02:54 20/01/2008 17:10:52 20/01/2008	At ACME TRUCKING, 1.36 mi NE of Easton, Wiltshire At ACME TRUCKING, 1.37 mi NE of Easton, Wiltshire At ACME TRUCKING, 1.36 mi NE of Easton, Wiltshire Daily Business Mileage	10.63 mi 0.00 mi 3.13 mi 14.38 mi	0:21:45 0:09:48	2:58:10 5:14:50 n/a



Simply click here on each journey to open Activity Report for individual journey analysis.

- Validating individual journeys
- Identifying private mileage in working hours
- Investigating anomalies
- Auditing fuel consumption
- Noticing unusual travel patterns.



Travel Cost Reports use the Travel Report and figures relating to vehicle type, fuel consumption and running costs to calculate costs of completing a job.

Approximate Travel Cost

This is an approximation and is only intended to give a guide to your travel cost.

Journey Info

Туре Renault Espace 2.2Dci

Diesel Fuel Type Petrol (pounds/litre) £1.04 66.25 mi Distance Travelled 26 mph Average Speed 53 mph Highest Speed

Economy Type(s) Cost

Cost @ 31.0 Miles Per £10.10

- Billing customers accurately and ensuring profit margins are maintained
- Determining the relative value of your customers
- Analysing the impact on costs of changing vehicle, wages or fuel consumption
- Analysing driver efficiency based on speed routes.



The Address Travel Report is an enhanced version of the standard Travel Report. In this variant, stop locations are compared against the postcode database to provide more detailed addresses.

TRACKER Vehicle Asset Management System



Address Travel Report

Fleet Information ACME Trucking
Groups Senior Managers

Time Period

Mon 28/01/08 00:00:00 - Tues 29/01/08 00:00:00

Vehicle Regional Manager - ABC 123

ESN G76892

28/01/2008 08:59:04 28/01/2008 12:45:02 28/01/2008 13:29:17	28/01/2008 09:40:42 28/01/2008 12:48:05 28/01/2008 14:20:42	0.36 mi E of Doncaster Carr, South Yorkshire Near - Kentmere Drive DONCASTER DN4 5FE 0.35 mi E of Doncaster Carr, South Yorkshire Near - Kentmere Drive DONCASTER DN4 5FE At Mercedes - Benz of York, 1.14 mi N	42.50 mi 0.00 mi	0:41:38	3:04:20 0:41:12
12:45:02 28/01/2008	12:48:05 28/01/2008	DN4 5FE 0.35 mi E of Doncaster Carr, South Yorkshire Near - Kentmere Drive DONCASTER DN4 5FE	0.00 mi	0:03:03	0:41:12
		At Mercedes - Benz of York, 1,14 mi N			
		of Clifton, North Yorkshire Near - Galtres Financial Services Galtres House 3 Lysander Close YORK YO30 4GE	48.75 mi	0:51:25	0:05:35
28/01/2008 14:26:17	28/01/2008 14:43:13	At Customer No 2324, 0.46 mi NE of Storwood, North Yorkshire Near - Ploughhorse Way Storwood YORK YO24 3ZZ	8.13 mi	0:16:56	4:11:00
28/01/2008 14:26:17	28/01/2008 14:43:13	At Customer No 2324, 0.46 mi NE of Storwood, North Yorkshire Near - Ploughhorse Way Storwood YORK YO24 3ZZ	0.00 mi	0:02:11	1:22:43
28/01/2008 20:19:07	28/01/2008 20:22:08	At Base, 0.46 mi NE of Storwood, North Yorkshire Near - Scimitar Close Storwood YORK YO24 3ZV	0.63 mi	0:03:01	n/a
		Daily Business Mileage	100.00 mi		



Simply click here on each journey to open Activity Report for each journey.

- Validating call plan/customer visits
- Auditing time on site
- Highlighting anomalies.



The Time Sheet Reports are the most frequently used reports. They intelligently collate data collected automatically into a timesheet report detailing working hours, total travel time, distances and so on. With the privacy option fitted to vehicles, it also reports private mileage.

TRACKER Vehicle Asset Management System



Region 12-ABC 123

G01651

Vehicle

ESN

Time Sheet

Fleet Information Vending Service
Groups Central Region

 One Week From
 Mon 03/12/07

 Shift Pattern
 07:35:00 - 19:00:00

	Mon	Tues	Wed	Thur	Fri	Sat	Sun	Weekly Totals	Shift Average
Start Time	08:12	08:13	10:49	09:33	08:14	-	-		09:00
Stop Time	16:28	16:41	15:55	14:35	13:33	-	-		15:26
Travelled Hours	01:29	03:47	02:47	01:00	02:33	-	-	11:36	02:19
Stopped Hours	06:46	04:39	03:39	04:01	02:45	-	-	21:50	04:22
Distance Travelled	33.13 mi	129.38 mi	151.88 mi	24.38 mi	100.00 mi	0.00 mi	0.00 mi	438.75 mi	87.50 mi
Privacy Mileage	2.50 mi	3.13 mi	6.25 mi	3.75 mi	0.00 mi	0.00 mi	0.00 mi	15.63 mi	3.75 mi
Total Hours	08:15	08:27	06:27	05:02	05:19	-	-	33:31	6:42
Total Stops	6	16	6	7	6	-	-	41	8

- Validating timesheets
- Auditing overtime claims
- Measuring call rate per day
- Compliance with company shift guidelines (working hours).



This report allows users to select a time period in which to produce the equivalent of a call plan. In this example below, the user has entered their customer base into the TRACKER system so that the report provides meaningful descriptions of stop locations.

TRACKER Vehicle Asset Management System



Stopped Report

Fleet InformationElectriciansVehicleABC 123GroupsSouthESNG131619

Time Period Mon 28/01/08 00:00:00 - Thur 31/01/08 00:00:00

Stop	Start	Location At Stop	Distance Travelled	Stopped	Time Travelled
		Started At At Base, 0.67 mi S of Bridgwater, Somerset			
28/01/08 16:14:53	28/01/08 16:20:31	At Costcutter, 0.12 mi SE of North Petherton, Somerset	3.13 mi	0:05:38	0:12:36
28/01/08 16:30:23	28/01/08 17:36:36	At Base, 0.67 mi S of Bridgwater, Somerset	3.13 mi	1:06:13	0:09:52
28/01/08 17:47:01	29/01/08 12:08:12	At Tesco, 0.11 mi E of Bridgwater, Somerset	1.25 mi	18:21:11	0:10:25
29/01/08 12:36:35	29/01/08 12:40:29	At Safeway W-s-M, 0.36 mi W of West Wick, Somerset	20.00 mi	0:03:54	0:28:23
29/01/08 12:42:05	29/01/08 12:59:35	At Safeway W-s-M, 0.41 mi W of West Wick, Somerset	0.00 mi	0:17:30	0:01:36
29/01/08 13:26:08	29/01/08 13:51:56	At Morrisons, 0.54 mi N of Avonmouth, Bristol	18.13 mi	0:25:48	0:26:33
29/01/08 13:55:21	29/01/08 14:52:20	0.51 mi NW of Avonmouth, Bristol	0.63 mi	0:56:59	0:03:25
29/01/08 14:59:25	29/01/08 16:57:17	At A & B Smith Ltd, 1.13 mi W of Hallen, Gloucestershire	3.75 mi	1:57:52	0:07:05
29/01/08 17:40:27	30/01/08 06:12:19	At Base, 0.67 mi S of Bridgwater, Somerset	39.38 mi	12:31:52	0:43:10
30/01/08 06:52:48	30/01/08 06:58:02	At Freshfood Product Ltd, 0.64 mi N of Queen Camel, Somerset	24.38 mi	0:05:14	0:40:29
30/01/08 08:22:57	30/01/08 09:02:07	At Water Supplies, 0.98 mi SE of Sherborne St John, Hampshire	75.63 mi	0:39:10	1:24:55
30/01/08 09:52:52	30/01/08 15:29:50	At TRACKER Network, 0.32 mi NW of Cowley, Greater London	41.25 mi	5:36:58	0:50:45
30/01/08 17:57:12	30/01/08 18:01:38	On Furlongs Avenue, 0.79 mi SW of Bridgwater, Somerset	145.00 mi	0:04:26	2:27:22
30/01/08 18:04:11	n/a	At Base, 0.67 mi S of Bridgwater, Somerset	0.63 mi	n/a	00:02
Totals			376.25 mi	42:12	07:49

- Detailed analysis of work flow/call plan/ customer visits
- Automated daily report/running sheet.

The company mileage report details business journeys for a month. It differentiates between private and business use where a privacy button is fitted and can be used to substantiate travel expense claims.

TRACKER Vehicle Asset Management System



Company Vehicle Fuel & Mileage Report

Vehicle Business Manager
Groups Managers
Time Period November 2007

DATE	JOURNEY DETAILS(FROM - TO)	MILEAGE	BUSINESS	
01- Nov	Easton, Wiltshire - Ladywood, West Midlands;	95.6 mi	95.6 mi	
02- Nov	Ladywood, West Midlands - Tredington, Gloucestershire; Tredington, Gloucestershire - Easton, Wiltshire; Easton, Wiltshire - Easton, Wiltshire;	42.5 mi	42.5 mi	
03- Nov	Easton, Wiltshire - Allington, Wiltshire; Allington, Wiltshire - Easton, Wiltshire; Easton, Wiltshire - Swindon, Wiltshire; Swindon, Wiltshire - Toothill, Wiltshire; Toothill, Wiltshire; Malcot, Wiltshire; Chippenham, Wiltshire; Chippenham, Wiltshire - Chippenham, Wiltshire;	56.9 mi	56.9 mi	
04- Nov	Easton, Wiltshire - Hardenhuish, Wiltshire; Hardenhuish, Wiltshire - Easton, Wiltshire; Easton, Wiltshire - Chippenham, Wiltshire; Chippenham, Wiltshire - Easton, Wiltshire; Easton, Wiltshire - Easton, Wiltshire; Easton, Wiltshire - Easton, Wiltshire; Easton, Wiltshire; Easton, Wiltshire; Easton, Wiltshire; Easton, Wiltshire; Easton, Wiltshire;	7.5 mi	7.5 mi	
05- Nov	No details available	0.0 mi	0	
06- Nov	Easton, Wiltshire - Wickham, Berkshire; Cowley, Greater London - Chippenham, Wiltshire; Chippenham, Wiltshire - Easton, Wiltshire;	118.1 mi	118.1 mi	
07- Nov	Easton, Wiltshire - Hardenhuish, Wiltshire; Hardenhuish, Wiltshire - Alton, Hampshire; Alton, Hampshire - Alton, Hampshire; (Missing) - Crooked Soley, Wiltshire; Crooked Soley, Wiltshire - Easton, Wiltshire; Easton, Wiltshire; Easton, Wiltshire; Easton, Wiltshire; Easton, Wiltshire; Easton, Wiltshire - Easton, Wiltshire; Easton, Wiltshire - Easton, Wiltshire;	110.0 mi	110.0 mi	
08- Nov	Easton, Wiltshire - Shepherd's Bush, Greater London; Shepherd's Bush, Greater London - Shepherd's Bush, Greater London; Shepherd's Bush, Greater London - Shepherd's Bush, Greater London;	90.6 mi	90.6 mi	
09- Nov	Shepherd's Bush, Greater London - Shepherd's Bush, Greater London; St John's Wood, Greater London - Hardenhuish, Wiltshire; Easton, Wiltshire - Sutton Benger, Wiltshire; Sutton Benger, Wiltshire - Easton, Wiltshire;	18.1 mi	18.1 mi	
10- Nov	Easton, Wiltshire - Easton, Wiltshire; Easton, Wiltshire - Hardenhuish, Wiltshire; Hardenhuish, Wiltshire - Easton, Wiltshire; Easton, Wiltshire - Theale, Berkshire; Theale, Berkshire - St Michaels, Kent; St Michaels, Kent - Easton, Wiltshire; Easton, Wiltshire; Easton, Wiltshire;	138.1 mi	138.1 mi	

Total Mileage: 677.40 mi
Total Claimed Business Mileage: 677.40 r

Signed Claimant:	Signed Approved:
Date:	Date:



Simply click here on each day to provide a drill down to an individual Travel Report.

- Recording business use of company vehicles
- Automating expenses claims.



The Activity Reports provide users with a list of every vehicle's update over a selectable time period, detailing time, location, speed, direction and reason for event.

Download raw data (If you add .csv this will then open in Excel Automatically.)

TRACKER Vehicle Asset Management System

Activity Report

 Fleet Information
 ACME Trucking

 Vehicle
 Regional Manager - ABC 123

Groups Managers **ESN** G76892

Time Period Mon 28/01/08 14:25:00 - Mon 28/01/08 14:44:00

Time	Location	Speed	Heading	Reason
Mon 28/01/08 14:26:17	At Mercedes - Benz of York, $1.15\ \mathrm{mi}\ \mathrm{N}$ of Clifton, North Yorkshire	6 mph	NE	Started Report
Mon 28/01/08 14:27:16	At Mercedes - Benz of York, 0.67 mi E of Rawcliffe, North Yorkshire $$	25 mph	SW	Timed Event
Mon 28/01/08 14:28:16	On Clifton Moor Gate, 0.47 mi NE of Rawcliffe, North Yorkshire	20 mph	N	Timed Event
Mon 28/01/08 14:29:16	On A1237, 0.43 mi N of Rawcliffe, North Yorkshire	15 mph	SW	Timed Event
Mon 28/01/08 14:30:16	On A1237, 0.40 mi NW of Rawcliffe, North Yorkshire	23 mph	SW	Timed Event
Mon 28/01/08 14:31:16	On A1237, 0.46 mi W of Rawcliffe, North Yorkshire	7 mph	SW	Timed Event
Mon 28/01/08 14:32:16	On A1237, 0.57 mi E of Nether Poppleton, North Yorkshire	31 mph	SW	Timed Event
Mon 28/01/08 14:33:16	On A1237, 0.55 mi SE of Nether Poppleton, North Yorkshire	31 mph	SW	Timed Event
Mon 28/01/08 14:34:16	On A1237, 0.64 mi N of Knapton, North Yorkshire	24 mph	SW	Timed Event
Mon 28/01/08 14:35:16	On A1237, 0.26 mi W of Knapton, North Yorkshire	38 mph	S	Timed Event
Mon 28/01/08 14:36:16	On A1237, 0.66 mi SW of Knapton, North Yorkshire	38 mph	S	Timed Event
Mon 28/01/08 14:37:16	On A1237, 0.87 mi SW of Acomb, North Yorkshire	48 mph	S	Timed Event
Mon 28/01/08 14:38:16	0.83 mi NE of Askham Bryan, North Yorkshire	23 mph	SE	Timed Event
Mon 28/01/08 14:39:16	On A1237, 0.54 mi E of Askham Bryan, North Yorkshire	54 mph	SW	Timed Event
Mon 28/01/08 14:40:16	On Manor Heath, 0.58 mi NW of Copmanthorpe, North Yorkshire	31 mph	E	Timed Event
Mon 28/01/08 14:41:16	At Regional Office, 0.46 mi N of Copmanthorpe, North Yorkshire	3 mph	NE	Timed Event
Mon 28/01/08 14:42:16	At Regional Office, 0.46 mi NE of Copmanthorpe, North Yorkshire	0 mph	E	Timed Event
Mon 28/01/08 14:43:13	At Regional Office, 0.46 mi NE of Copmanthorpe, North Yorkshire	0 mph	N	Stopped Report



Click here to download data to export into Excel.

- Detailed analysis of journey data
- Compiling bespoke reports
- Analysing routes taken.



VAM Alerts can be set up by the user to alert either by SMS, email or pop-up when the alert has occurred. Alerts can be configured for main power removed; input on, input off; heartbeat; overspeed, overspeed end; idle on, idle off; and timed report. Shown here is an email alert notification.

From: TRACKER Report Sent: 19 February 2008 06:19 To: John Smith

Subject: TRACKER Vam Alerts



TRACKER Vehicle Asset Management System

Speeding Alert

Speeding alert received from vehicle John Smith - ABC 123

at 06:19:05 on Tuesday February 19 2008

Company - ACME Trucking

Location - On M4, 0.14 mi SW of Woodlands St Mary, Berkshire

Speed - 84 mph

- Notifying driver/ manager of alert condition
- Duty of Care compliance
- Identification of unauthorised/out of hours use
- Notification of departure/arrival at/from specified location.



This report provides a list of alerts that have been sent by the system over a selectable time period.

TRACKER Vehicle Asset Management System



VAM Alert Report

 Fleet Information
 ACME Sales
 Vehicle 1

 Groups
 Sales Managers
 ESN
 G43712

Time Period Tues 01/01/08 14:25:00 - Thur 28/02/08 14:44:00

Alert Name	Date	Location
Started	Mon 18/02/08 12:53:33	At TRACKER Network, 0.40 mi NW of Cowley, Greater London
Started	Mon 18/02/08 13:00:49	At TRACKER Network, 0.40 mi NW of Cowley, Greater London
Started	Mon 18/02/08 13:00:49	At TRACKER Network, 0.40 mi NW of Cowley, Greater London
Started	Mon 18/02/08 16:40:23	At TRACKER Network, 0.48 mi NW of Cowley, Greater London
Over speed	Mon 18/02/08 17:22:46	On M4, 0.78 mi SE of Tidmarsh, Berkshire
Over speed	Mon 18/02/08 17:37:37	On M4, 1.01 mi E of Hungerford Newtown, Berkshire
Started	Mon 18/02/08 19:23:17	On M4, 0.94 mi SE of Baydon, Wiltshire
		Day's number of alerts: 7
Started	Tues 19/02/08 05:48:54	At Corporate Sales Headquarters, 1.35 mi NE of Easton, Wiltshire
Over speed	Tues 19/02/08 06:11:14	On M4, 0.32 mi N of Badbury, Wiltshire
Over speed	Tues 19/02/08 06:16:09	On M4, 0.81 mi SE of Baydon, Wiltshire
Over speed	Tues 19/02/08 06:19:05	On M4, 0.33 mi SW of Woodlands St Mary, Berkshire
Over speed	Tues 19/02/08 06:22:49	On M4, 0.34 mi SW of Welford, Berkshire
Over speed	Tues 19/02/08 06:28:29	On M4, 1.17 mi N of Wellhouse, Berkshire
Over speed	Tues 19/02/08 06:30:01	On M4, 0.57 mi S of Yattendon, Berkshire
Over speed	Tues 19/02/08 06:31:25	On M4, 0.78 mi E of Burnt Hill, Berkshire
Over speed	Tues 19/02/08 06:33:33	On M4, 0.61 mi SW of Tidmarsh, Berkshire
Over speed	Tues 19/02/08 06:39:13	On M4, 0.61 mi E of Pingewood, Berkshire
Over speed	Tues 19/02/08 06:44:21	On M4, 0.76 mi NW of Emmbrook, Berkshire
Over speed	Tues 19/02/08 06:46:01	On M4, 1.31 mi SW of Shurlock Row, Berkshire
Over speed	Tues 19/02/08 06:49:53	On M4, 0.81 mi N of Paley Street, Berkshire
		Day's number of alerts: 13

Total number of alerts: 20

- Out of hours usage
- Audit trail for alert reporting (for example proving that a driver has been emailed relating to overspeed).



This report allows the user to enter business rules relating to guidelines on use of company vehicles. It then automatically filters data over the period of the selected week and highlights infringements to the company driver policy.

TRACKER Vehicle Asset Management System



Duty of Care Report

Fleet Information Vending Service Vehicle Region 12-ABC 123

Groups Central; Central Division **ESN** G01651

 One Week From
 Mon 10/12/07

 Shift Pattern
 08:00 - 17:00

		Total Driving Hours	Business Hours	Private Hours	Total Distance	Business Distance	Private Distance	Journeys Over 2 Hours	Journeys Inc. Speed Violation	Total Speed Violations	Journeys Out of Shift Hours
••••	Monday	01:51	01:25 - 77%	00:26 - 23%	35.63 mi	33.13 mi - 93%	2.50 mi - 7%	0	1	2	2
	Tuesday	03:56	03:37 - 92%	00:19 - 8%	132.50 mi	129.38 mi - 98%	3.13 mi - 2%	0	1	5	2
	Wednesday	05:24	04:59 - 92%	00:25 - 8%	271.88 mi	265.63 mi - 98%	6.25 mi - 2%	1	1	8	3
	Thursday	01:23	00:58 - 70%	00:25 - 30%	28.13 mi	24.38 mi - 87%	3.75 mi - 13%	0	0	0	4
	Friday	02:30	02:30 - 100%	00:00 - 0%	100.00 mi	100.00 mi - 100%	0.00 mi - 0%	0	1	9	0
	Saturday	01:50	01:40 - 91%	00:10 - 9%	91.25 mi	90.00 mi - 99%	1.25 mi - 1%	0	1	3	0
	Sunday	00:11	00:04 - 36%	00:07 - 64%	1.25 mi	0.63 mi - 50%	0.63 mi - 50%	0	0	0	0
	Non Compliances	0	0	6	o	o	6	1	5	27	11

Typical Use

Duty of Care compliance.



Simply click on link for each day to produce daily Travel Reports for detailed analysis.



The weekly Time Summary provides a comparative summary of vehicle use and activity.

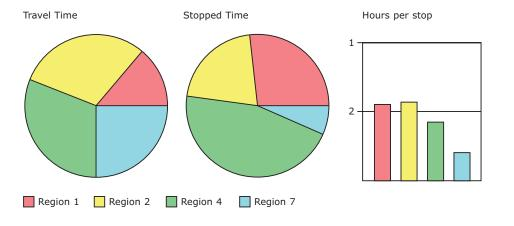
TRACKER Vehicle Asset Management System



Time Summary

Fleet Information Group One Week From Shift Pattern Northern Service Team North Mon 03/12/07 07:51:00 - 19:00:00

					Daily Average						
Vehicle	Total Travel Hours	Total Stopped Hours	Total Hours	Total Stops	First Start Time	Last Stop Time	Travel Hours	Stopped Hours	Total Hours	Stops	Hours Per Stop
Region 1	5:06	17:57	23:03	22	11:15	15:25	01:01	04:28	05:29	4	01:07
Region 2	11:02	13:56	24:58	24	10:32	15:32	02:12	04:38	06:50	4	01:09
Region 4	11:11	30:44	41:55	35	08:28	16:51	02:13	06:08	08:21	7	00:52
Region 7	9:22	4:23	13:46	11	09:33	16:26	04:40	02:11	06:51	5	00:26
Total Average	36:42 9:10	67:01 16:45	103:44	92 23	09.57	16:03	02:31	04:21	06:52	5	00:53





Click on this link to run a Travel Report for this vehicle for the specified time.

- Comparing performance
- Identifying anomalies
- Monitoring average stop time
- Monitoring average travel time.

Vehicle 16

12

The Fleet Utilisation Report graphically illustrates vehicle use.

TRACKER Vehicle Asset Management System Fleet Utilisation Fleet Information ACME Field Service Southern Team Wed 07/11/07 **Shift Pattern** 12:00:00 - 17:00:00 Travelling Idling Travelling **Duration** % Distance Travelled 12 16 17 Vehicle 1 90.00 mi 01:59 39% Vehicle 2 Vehicle 3 01:04 21% 35.00 mi Vehicle 4 Vehicle 5 00:42 14% 33.75 mi Vehicle 6 Vehicle 7 01:04 20% 28.13 mi Vehicle 8 22% 41.88 mi 01:09 Vehicle 9

red indicates idling. 15% 18.13 mi 00:46 Vehicle 10 Vehicle 11 37% 105.00 mi 01:55 Vehicle 12 0.00 mi 00:23 6% Vehicle 13 00:17 4.38 mi Vehicle 14 Vehicle 15 19% 19.38 mi 01:00

00:58

01:44

34%

18.75 mi

0.00 mi

1.25 mi

Vehicle 17 Vehicle 18 13 16 17

> Summary: vehicles in use 17 18 13 14 15 16

Typical Use

Click on each link to

for this journey.

produce Activity Reports

Blue indicates travelling;

- Identifying maximum fleet in use at any one time
- Identifying patterns of usage
- Identifying vehicles not used
- Identifying periods of vehicle availability for other work.

The Weekly Exceptions Report alerts managers to critical exceptions which have occurred during a specified week. These comprise overspeed, idling and main vehicle battery disconnection.

TRACKER Vehicle Asset Management System



Weekly Exceptions

Fleet InformationACME Corporate SalesGroupSouthOne Week FromMon 14/01/08

Warning		Number of Warnin	gs Total Duration	
Vehicle 1		4	00:25:53	
Vehicle 2 Over Speed Idle Warning		13 2	00:14:27 00:13:52	
Vehicle 3 Over Speed Idle Warning Vehicle 4		7 1	00:05:39 00:05:31	
Idle Warning Main Power Removed		1 3	01:52:33 00:16:33	
Warning	Time	Location	Speed D	uration
Idle Warning	Wed 16/01/08 20:14:12	At Denise's Office, 0.43 mi E of L	ittle Kingshill, Buckinghamshire 0 mph 0:	1:52:33
• Main Power Removed	Wed 16/01/08 20:08:40	At Denise's Office, 0.43 mi E of L	ittle Kingshill, Buckinghamshire 0 mph 00	0:05:31
•• Main Power Removed	Wed 16/01/08 20:08:38	At Denise's Office, 0.44 mi E of L	ittle Kingshill, Buckinghamshire 0 mph 00	0:05:31
• Main Power Removed	Tues 15/01/08 11:27:47	At Denise's Office, 0.44 mi E of L	ittle Kingshill, Buckinghamshire 0 mph 00	0:05:31
Vehicle 5 Over Speed Idle Warning		84 2	02:30:00 00:10:32	
Total Overspeed Total Idle Time Total Main Power Remov	ved	104 10 3	02:50:06 02:48:21 00:16:33	
Total Group Exception		117	05:38:27	



Click on summary to reveal detail.



Click on vehicle name to provide Travel Report on specified period.

- Fuel savings by reducing idling and speeding
- Complying with Driving Policy and Highway
 Code
- Identifying tampering (main power removed).



The Fleet Visit Report can be produced by users specifying a postcode, custom point of interest or location on a map. It will then report on which vehicles visited these locations and whether another vehicle was at that location at the same time.

TRACKER Vehicle Asset Management System



Fleet Visit

Fleet Information Service - South

Group Time Period Radius Sun 10/02/08 00:00:00 - Sun 17/02/08 00:00:00 3000 meters

Vehicle	Visits	Location			Du
Bob - ABC	12314	Cowley Business	Park;High Street;Cowley;UXBRII	DGE;Greater London;UE	38 2AD18
Date	Left Locat	tion	Time	Duration	
Mon	11 Feb		08:37 - 08:41	00:03	
Mon	11 Feb		08:48 - 10:22	01:33	
Mon	11 Feb		10:27 - 11:02	00:34	
Mon	11 Feb		11:07 - 11:11	00:04	
Mon	11 Feb		11:14 - 16:32	05:17	
Tues	12 Feb		12:57 - 13:25	00:27	
Tues	12 Feb		13:33 - 13:52	00:18	
Wed	13 Feb		08:47 - 10:14	01:26	
Wed	13 Feb		13:24 - 13:51	00:26	
Wed	13 Feb		14:00 - 16:12	02:12	
Thur	14 Feb		09:06 - 09:39	00:32	
Thur	14 Feb		09:49 - 12:35	02:46	
Thur	14 Feb		12:40 - 12:43	00:02	
Thur	14 Feb		12:46 - 15:51	03:05	

Bill - GDH 543 3	Cowley Business Park;	High Street;Cowley;UXBR	IDGE;Greater London;UB8 2	2AD 00:33
Date Left Loca	ition	Time	Duration	
Thomas 4.4 Each		10.04 10.05	00.00	

Dute Left Location	Time	Duracion
Thur 14 Feb	13:04 - 13:05	00:00
Thur 14 Feb	13:05 - 13:33	00:28
Thur 14 Feb	15:43 - 15:48	00:04

Totals 19:26

Highlighting indicates

more than one vehicle at this location at this time.

- Audit trail for time at customer site
- Measuring nonproductive time at unauthorised locations
- Monitoring time spent at base, suppliers etc.
- Identifying where more than one vehicle is at the same location.



The Congestion Report shows when vehicles in a group have entered the London Congestion Charge zone. It differentiates between vehicles entering the zone and stopping, and those vehicles which have simply passed through the zone.

TRACKER Vehicle Asset Management System



Congestion Report

 Fleet Information
 ABC Vending Ltd

 Group
 Service Engineers

 One Week From
 Mon 14/01/08

This report is for guidance only and may not reflect the exact charges applicable and should not be used as payment evidence

	Mon	Tue	Wed	Thur	Fri	Cost
Zone A - ABC 123		•	(O	©	£32.00
Zone B - FGH 234	•	© •	(©	•	£40.00
Zone C - MNP 654	(£8.00
Zone D - STM 123		(£8.00
Total						£88.00

Key



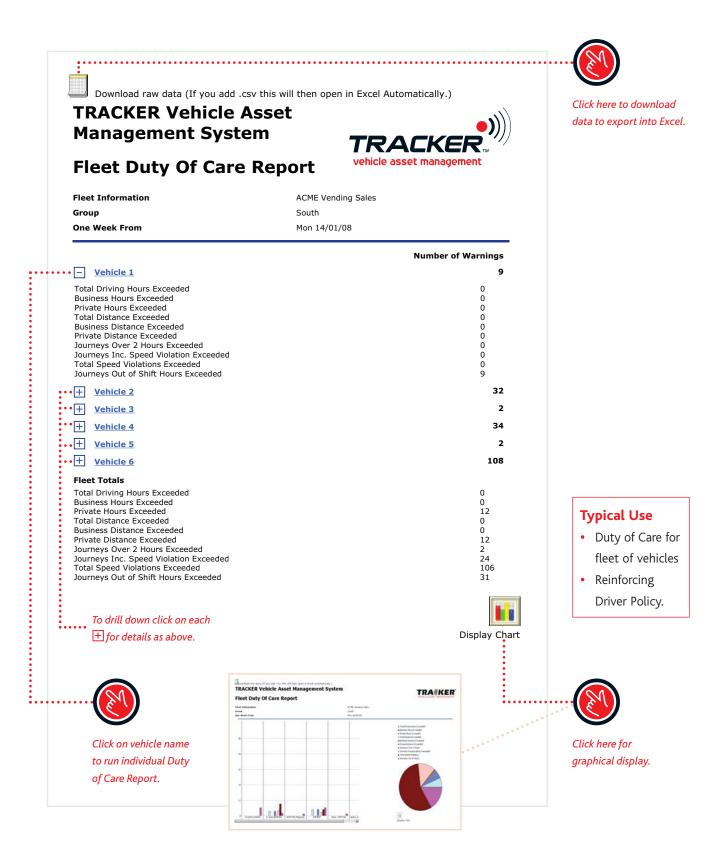
Entered zone but did not stop.



Entered zone and stopped.

- Monitoring Congestion Charges
- Identifying where vehicles incur charge but do not stop.

The Fleet Duty of Care Report is a weekly report which allows users to input driver policy parameters and report on where these have been breached both in a tabular format and graphically.



The Fleet Weekly Timesheet Summary provides all of the timesheets for a group of vehicles into one single report.

TRACKER Vehicle Asset Management System



Fleet Weekly Time Sheet Summary

 Fleet Information
 ACME Service

 Group
 South

 One Week From
 Mon 14/01/08

 Shift Pattern
 00:00:00 - 00:00:00

Vehicle		Mon	Tue	Wed	Thur	Fri	Sat	Sun	Weekly Totals
	• • • • • • • • • • • • • • • • • • • •	• • • • •	• • • • • • •		• • • • • • •	• • • • • • •			
Vehicle	First Start Time	10:58	09:19	09:15	08:45	07:35	-	-	
1	Last Stop Time	18:06	19:44	18:15	17:25	18:18	-	-	
	Total Hours	07:07	10:24	08:59	08:39	10:43	-	-	45:55
	Travelled Hours (Business)	01:29	02:54	04:03	02:41	02:25	-	-	13:32
	Travelled Hours (Private)	-	-	-	-	-	-	-	-
	Total Travelled Hours	01:29	02:54	04:03	02:41	02:25	00:00	00:00	13:32
	Stopped Hours	05:38	07:30	04:56	05:57	08:17	-	-	32:18
	Distance Travelled (Business)	28.13 mi	61.25 mi	86.25 mi	81.88 mi	35.63 mi	0.00 mi	0.00 mi	293.13 mi
	Distance Travelled (Private)	0.00 mi	0.00 mi	0.00 mi	0.00 mi	0.00 mi	0.00 mi	0.00 mi	0.00 mi
	Total Distance Travelled	28.13 mi	61.25 mi	86.25 mi	81.88 mi	35.63 mi	0.00 mi	0.00 mi	293.13 mi
Vehicle	First Start Time	-	09:01	09:53	08:46	08:26	-	-	
2	Last Stop Time	-	15:59	16:01	16:12	14:34	-	-	
	Total Hours	-	06:58	06:07	07:26	06:07	-	-	26:39
	Travelled Hours (Business)	-	01:34	01:57	03:55	04:21	-	-	11:47
	Travelled Hours (Private)	01:25	00:23	-	-	00:04	-	-	01:53
	Total Travelled Hours	01:25	01:58	01:57	03:55	04:25	00:00	00:00	13:39
	Stopped Hours	-	05:23	04:09	03:30	01:46	-	-	14:48
	Distance Travelled (Business)	0.00 mi	51.88 mi	56.25 mi	118.13 mi	130.63 mi	0.00 mi	0.00 mi	356.88 mi
	Distance Travelled (Private)	46.25 mi	0.63 mi	0.00 mi	0.00 mi	0.63 mi	0.00 mi	0.00 mi	47.50 mi
	Total Distance Travelled	46.25 mi	52.50 mi	56.25 mi	118.13 mi	131.25 mi	0.00 mi	0.00 mi	451.88 mi
Vehicle 3	First Start Time	-	-	20:07	10:00	-	-	-	
3	Last Stop Time	-	-	22:01	13:07	-	-	-	
	Total Hours	-	-	01:53	03:07	-	-	-	05:01



Click on link to run Travel Report for this vehicle for a specified period.

- Validating timesheets
- Auditing overtime claims
- Measuring call rate per day
- Complying with working hours guidelines.

The Fleet Distance Summary provides fleet managers with a snapshot view of weekly mileages by vehicle. If the vehicles are equipped with a privacy button option, the report differentiates private and business mileage.

TRACKER Vehicle Asset Management System



Fleet Distance Summary

 Fleet Information
 ACME Sales

 Group
 North

 One Week From
 Tues 01/01/08

 Shift Pattern
 00:00:00 - 00:00:00

			Daily Average	
Vehicle	Total Distance	Total Private	Distance Travelled	Private
Region 1	19.38 mi	16.25 mi	6.25 mi	5.00 mi
Region 2	26.88 mi	40.63 mi	26.88 mi	24.38 mi
Region 4	41.25 mi	0.00 mi	41.25 mi	0.00 mi
Region 7	0.00 mi	216.88 mi	0.00 mi	51.88 mi
Total	87.50 mi	273.75 mi	74.38 mi	81.25 mi

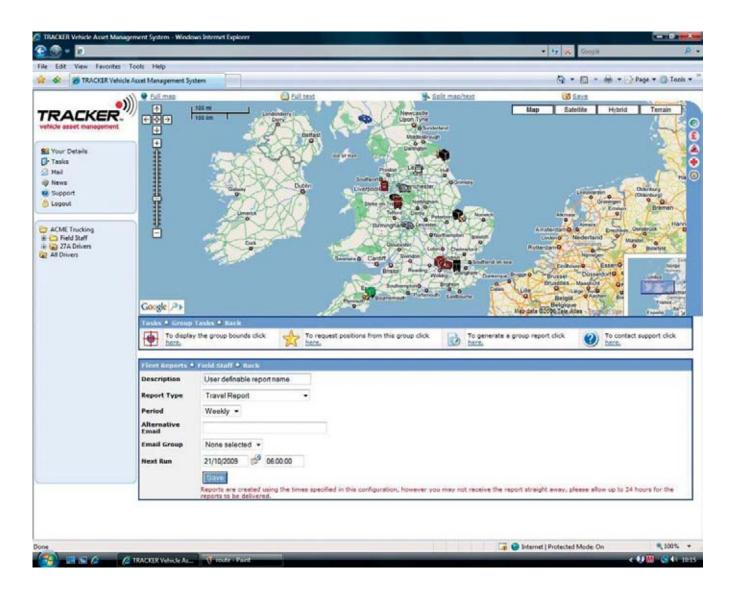


Simply click here to produce a Travel Report for more in-depth analysis.

- Identifying high mileage vehicles
- Inter-departmental mileage re-charges.



For ease of use of reports that are required regularly, it is possible to set up and schedule these reports to be run automatically and sent to a preferred address, or a group of addresses on a daily, weekly or monthly basis.



Reports which can be set up for emailing are:

- Travel Report
- Stopped Report
- Address Travel Report
- Activity Report
- Activity Report with Mail
- Weekly Exceptions Congestion Report

• Distance Summary

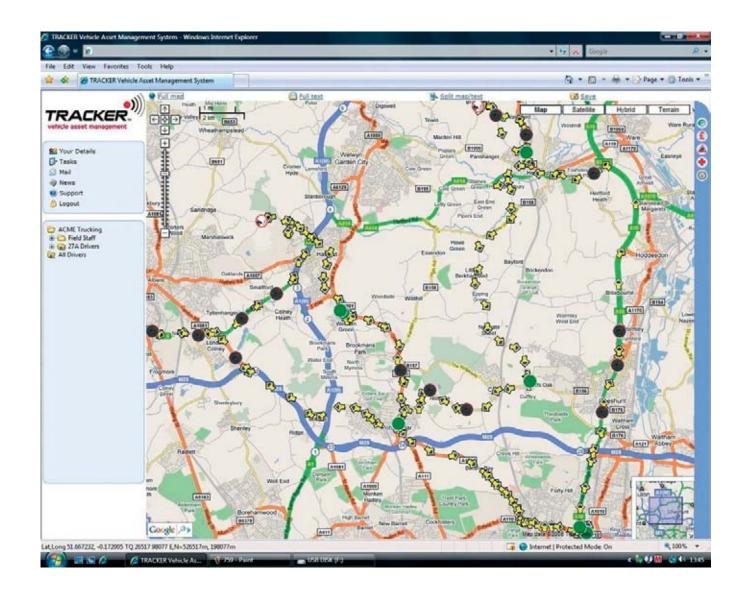
- Fleet Summary

• Duty of Care

· Timesheet Report.

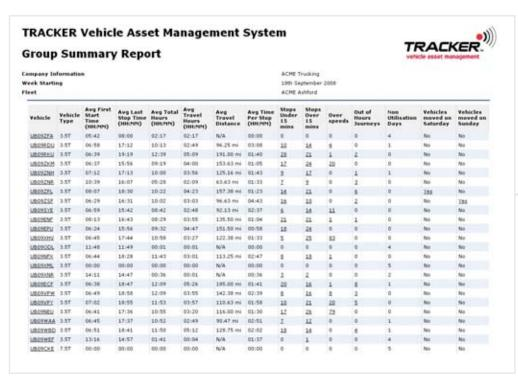


Individual vehicle journeys can be overlaid onto a map.

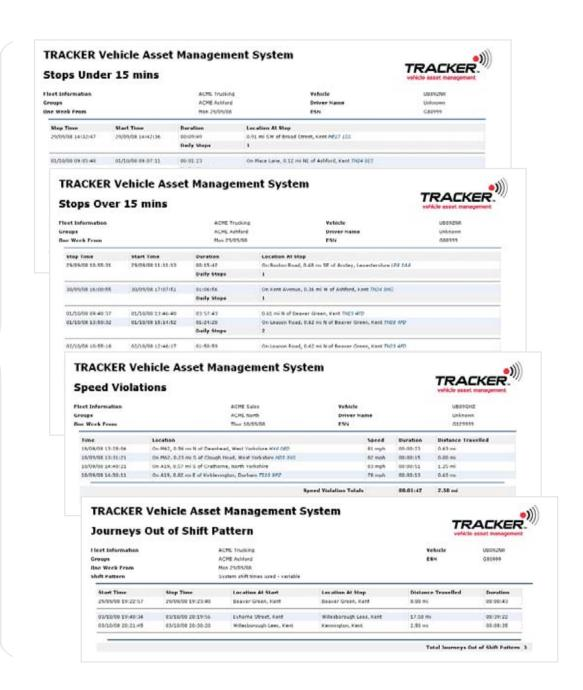


- Identifying routes taken
- Analysis of mileage discrepancies.

Fleet	Sur	nma	ry R	eport	t									TRA		R.)))
ompany Week Star		Son								E Trucki Septem						
Fleet	Yehicle Type Other	Vehicle Type 3.5T	Vehicle Type 7.5T	Avg First Start Time (HH:NH)	Avg Last Stop Time (HH.MM)	Ave Total Hours (HH:MM)	Avg Travel Hours (HHLMM)	Avg Travel Distance	Avg Time Per Stop (HBCP(N))	Stops Under 15 mins	Stops Over 15 mins	Vehicles Overspeeding	Vehicles Working Out Of Hours	Non Utilisation Days	Vehicles moved on Saturday	Vehicles moved on Sunday
ACHE Authors	4	17	1	07:53	16:36	08:42	03:12	126.34 mi	01:57	220	323	n	10	30	1	1
ACME Careff	á	31	0	07:07	16:00	00/53	03:30	127.37 mi	01:31	586	539	22	14	26	6	2
ACRE Euster	1	32	0	07:31	16:00	00:36	03:20	108.75 mi	01:48	442	544	12	2	24	1	4
ACME Eacatham	1	29	0	06/54	36:54	10:00	03:31	118.78 mi	01:55	249	9.72	1	1	37	4	0
ACME STREET	3	53	1	06:57	17:57	11:00	04:31	140.31 mi	81:34	223	235	15	10	34	6	Z
ACHE Landan	4	15	1	07:13	17:09	09:55	03:29	92.89 mi	01:50	324	326	11	13	14	6	4
ACHE Serciadie	5	24	3	06:40	17:36	10:56	04:36	143.90 mi	01:18	198	526	14	19	26	Z	1
ACHE HIDAD	4	14	2	06:57	15:58	09:01	03:20	126.80 mi	01:40	222	322	1	1	12	1	1
ACHE Wordsoner	1	12	3	06:55	16:48	09:53	02:56	96.28 mi	02:20	172	264	5	1		5	0



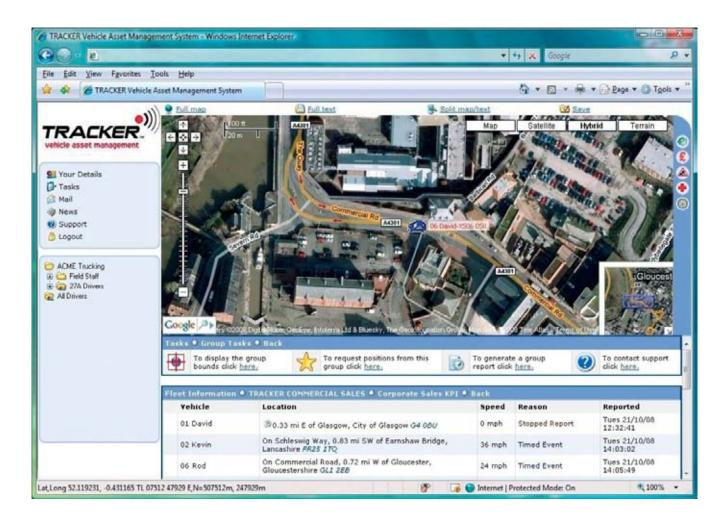
	ER Ve				ement	Syst	em			TRAC	KER
ompany Info eek Startin eet chicle chicle Type							ACME Trucking 18th September ACME Ashford UBORZPL 3.5T				
Lancia Co.											
UB0929L Day	First Start Time	Last Step Time	Worked Hours	Travel Hours	Total Distance	Stop Time	Stops Under 15 mins	Stops Over 15 mins	Over speeds	Dut of Hours Journeys	Vehicle Used
Day	Time	Time	Hours	Hours	Distance	Time				Journeys	tised
Day Hondas	18:53 07:04	Time 18:20	Hours 87:27	Hours 03:55	Distance 187.50 mi	03:07	mins 2		speeds 0	Journeys Tes	Used Yes
Day Hondas Tuesday	18:53 07:04	Time 18:20 18:22	Hours 87:27 11:17	03:55 04:56	187.50 mi 166.13 mi	03:07 05:53	mins 2		speeds 0 0	Journeys Yes No	Yes Yes
Day Honday Tuesday Wednesday	Time 10:53 07:04 07:21	Time 18:20 18:22 18:55	Hours 87:27 11:17 11:33	03:55 04:56 05:16	187.50 mi 166.13 mi 205.00 mi	03:07 05:53 06:13	mins 2		speeds 0 0 0	Journeys Yes No	Yes Yes Yes
Bandar Tuesdar Wednesdar Thursdar	Time 18:53 07:04 07:21 08:00	Time 18:20 18:22 18:55 18:56	87:27 11:17 11:33 10:55	03:55 04:56 05:16 03:16	187.50 mi 186.13 mi 205.00 mi 102.50 mi	03:07 05:53 06:13 07:21	mins 2		o 0 0 0 0	Yes No No	Yes Yes Yes Yes



The Fleet Summary report is a weekly multi-level report ideally suited to organisations that operate from multiple sites or those with diverse competencies. At the top level it provides an overall view of the performance of the entire fleet, comparing different sections against one another. The second level examines the individual sections by comparing the performance of vehicles against one another, and the final level provides a daily vehicle analysis.

At each level of the report, areas of interest or concern can be examined by selecting an appropriate link to generate a new report. Such reports include non-compliance with pre-defined working hours, vehicles working at the weekend and vehicles speeding.

The default screen layout provides users with the latest information on their fleets, both in a tabular format and overlayed on a map. Additionally it provides easy navigation to view history, run reports and administrate the system.







Otter House, Cowley Business Park, High Street, Cowley, Uxbridge, Middlesex UB8 2AD









TRACKER reserves the right to alter product specifications and pricing without prior notice.